GEO BOOT CAMP


"20 Terms for Geographers"



Map: detailed picture of the earth



Atlas: book of maps



Physical Map: map that shows the natural features

of our earth



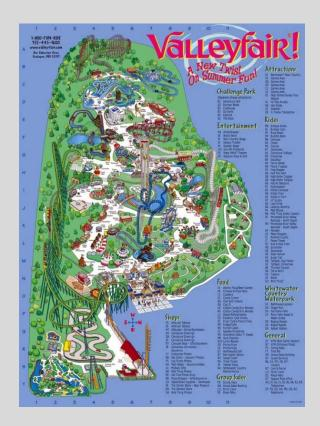
Political Map: map that shows human made

divisions of earth



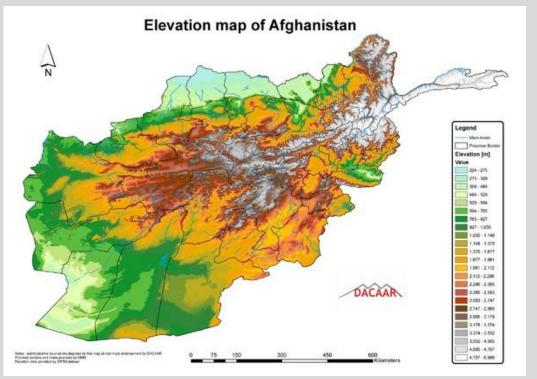
Special Purpose Map: any map used for a specific

purpose

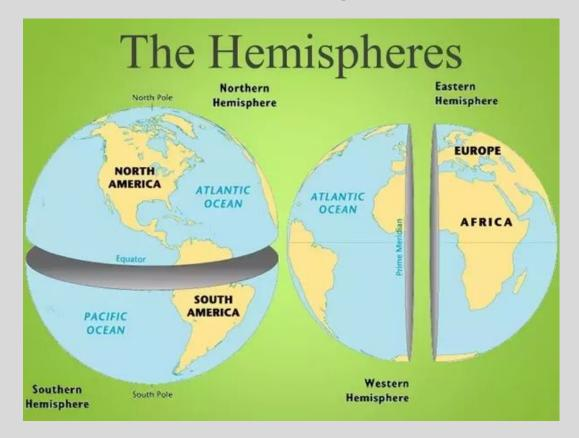


Elevation: the measure of height of earth's surface about sea-level (sea-level = avg level of earth's

oceans)

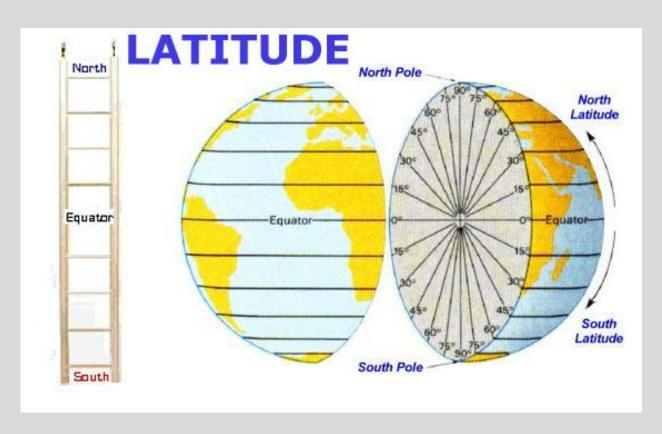


Hemisphere: half of the earth/sphere

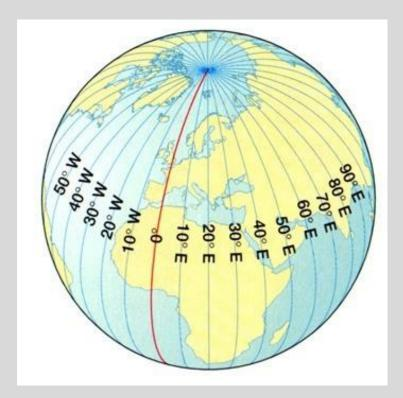


Latitude: the degrees north or south of the equator

(equator = 0)



Longitude: measure of degrees east and/or west of the Prime Meridian (PM = 0)

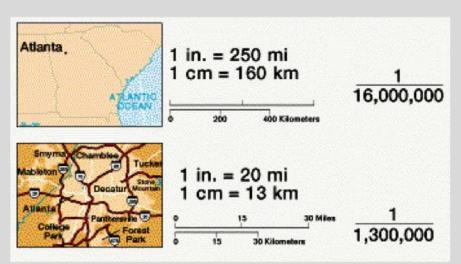


Map Key or Legend: explains the use of colors and

symbols on a map



Map Scale: explains the relationship between the distance covered on earth and a printed map





Urban: city



Rural: country/small town



Suburban: residential area between a city and the country



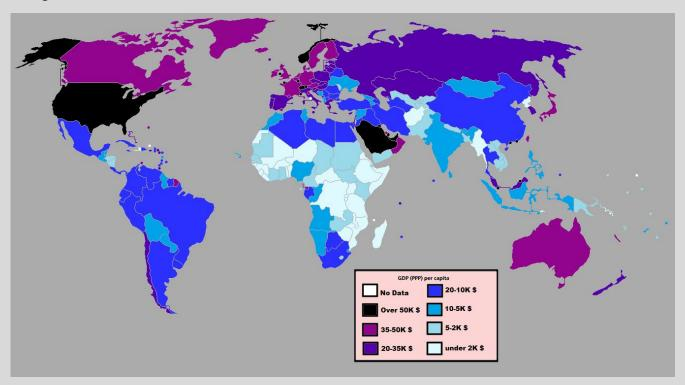
Population Density: average number of people living in a square unit of area



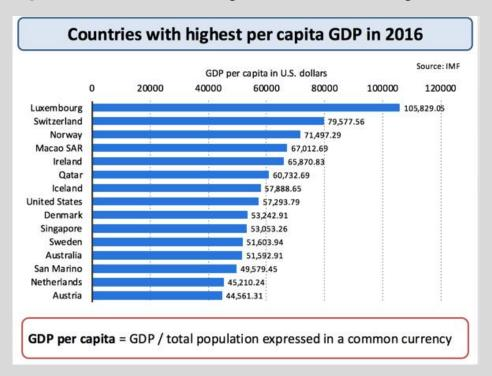
Economy: the combined wealth and resources available to a country



Per Capita Income: average money earned per person per year



GDP (Gross Domestic Product): total value of goods and services produced by a country in a year



Export: to send goods out of a country for profit



Import: to bring goods into a country

